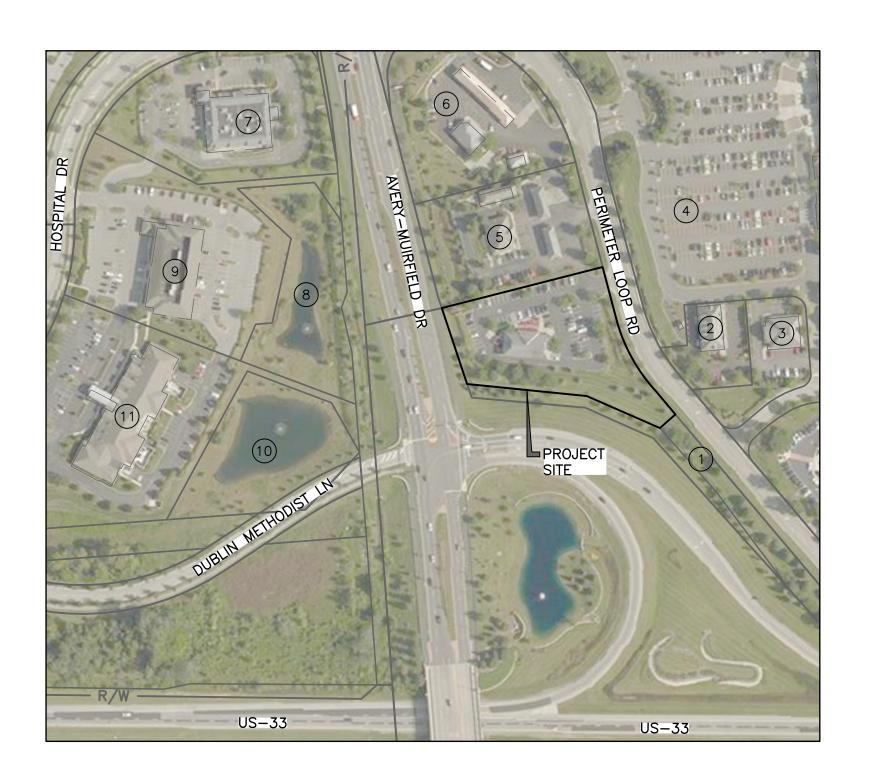
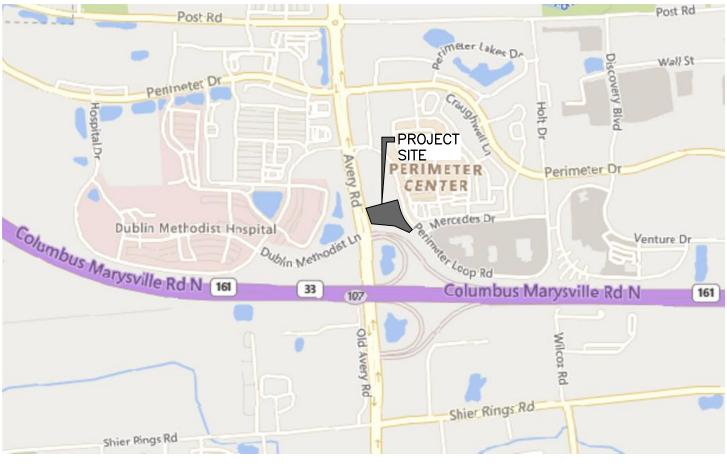
DUBLIN, OHIO

6665 PERIMETER LOOP RD, DUBLIN, OHIO 43017 FRANKLIN COUNTY







LOCATION MAP SCALE: 1" = 1000'

SHEET INDEX	
SHEET TITLE	SHEET NUMBER
COVER SHEET	1
SITE SURVEY & DEMOLITION PLAN	2
SITE PLAN	3
TRUCK TURN EXHIBIT	4
GRADING & UTILITY PLAN	5
LANDSCAPE AND TREE PROTECTION PLAN	6

WNER/APPLICANT


BUNDY BAKING SOLUTIONS 417 EAST WATER STREET URBANA, OHIO 43078 PHONE: (937) 652-2151 CONTACT: JODI FAGNANI

ENGINEER

ms consultants, inc.
2221 SCHROCK ROAD
COLUMBUS, OHIO 43229
PHONE: (614) 898-7100
CONTACT: BEN SIEMBIDA, P.E.

SURVEYOR

ms consultants, inc.
2221 SCHROCK ROAD
COLUMBUS, OHIO 43229
PHONE: (614) 898-7100
CONTACT: CHAD SNOW





800-362-2764 or 8-1-1 www.oups.org

ms consultants, engineers, architects, plan 2221 Schrock Road Columbus, Ohio 43228 Phone: (614) 898-7570 Fax: (614) 898-7570

IAL DEVELOPMENT PLAN
RA BREAD
PERIMETER LOOP RD
PURIN OH 43017

AMENDED FINAL DI

PROJECT NUMBER: 67-26618-00

SCALE:
AS NOTED
DATE:

3/27/2023 SHEET.:

OF

∩zbb18-∪∪\Docs\CAD\sneets_amended Iinal devleopment plan\C1.∪ COVER SHEE1.dwg, 4/5/z∪z3 4:41 PM

NEIGHBORING PARCEL INFORMATION

PLANNED COMMERCE DISTRICT

PLANNED UNIT DEVELOPMENT DISTRICT

PLANNED COMMERCE DISTRICT

PLANNED COMMERCE DISTRICT

PLANNED UNIT DEVELOPMENT DISTRICT

PLANNED UNIT DEVELOPMENT DISTRICT
PLANNED UNIT DEVELOPMENT DISTRICT

PLANNED UNIT DEVELOPMENT DISTRICT

273005359

273007475 273008182 273007383

273005363 273005781

273010472

273010474

273010471

273010473 273010470

CONTROL PT. #1

NORTH: 158,993.018

EAST: 1,784,567,450

NORTH: 159,062.733

EAST: 1,784,527.886

ELEV: 922.44'

ELEV: 924.01'

TBM #1

PROJECT CONTROL POINTS

CONTROL PT. #2

NORTH: 159,265.110

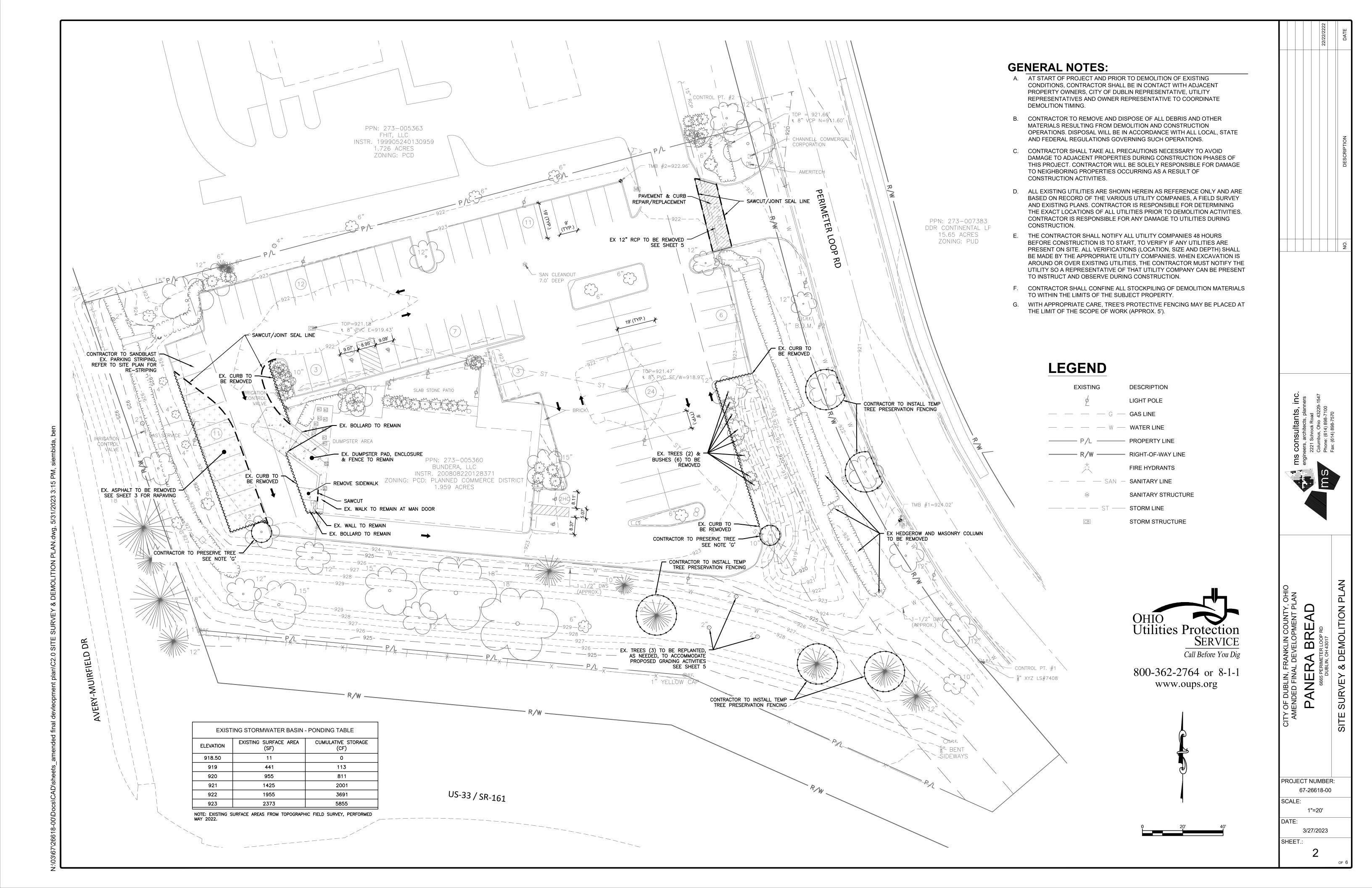
EAST: 1,784,459.654

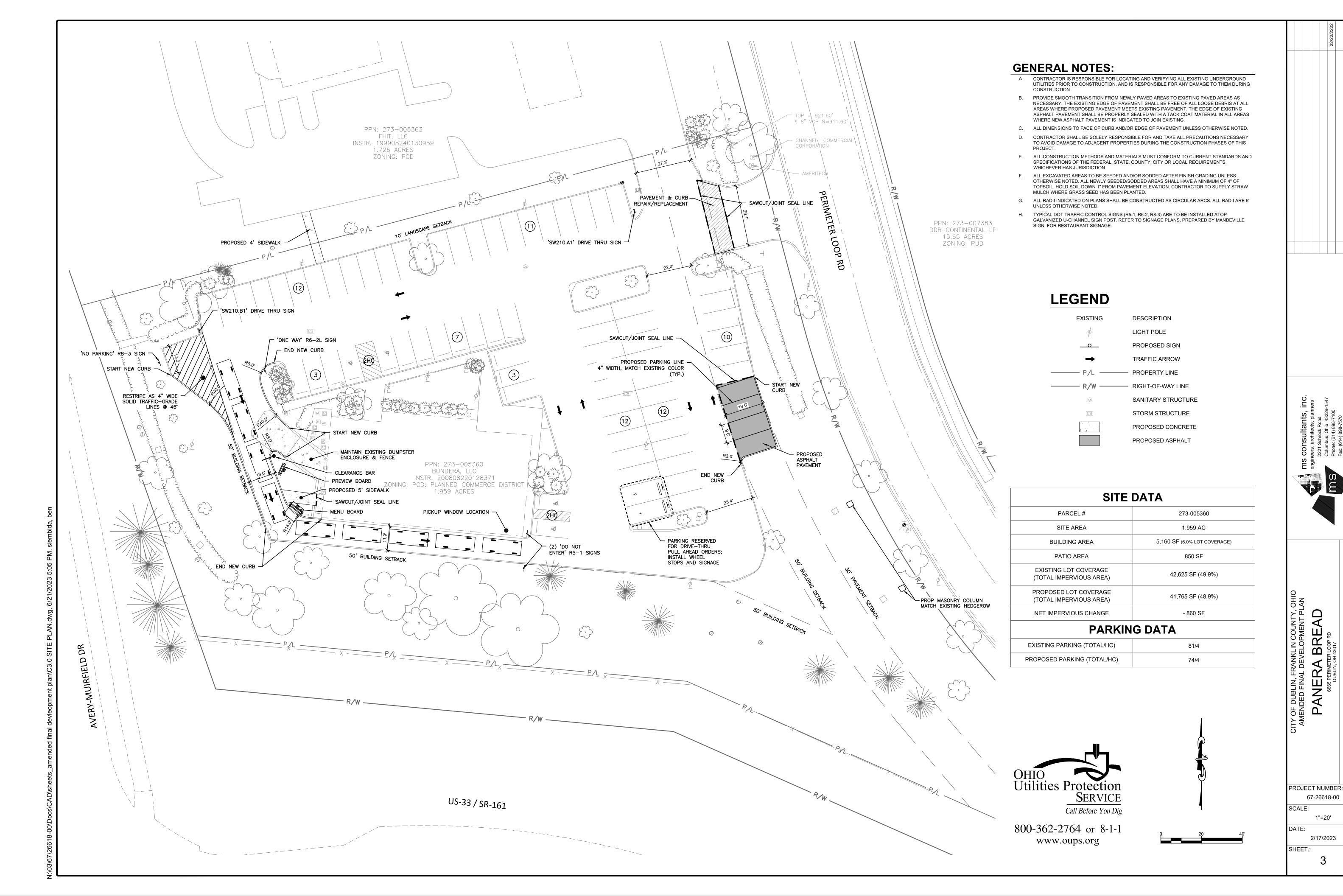
NORTH: 159,230.780

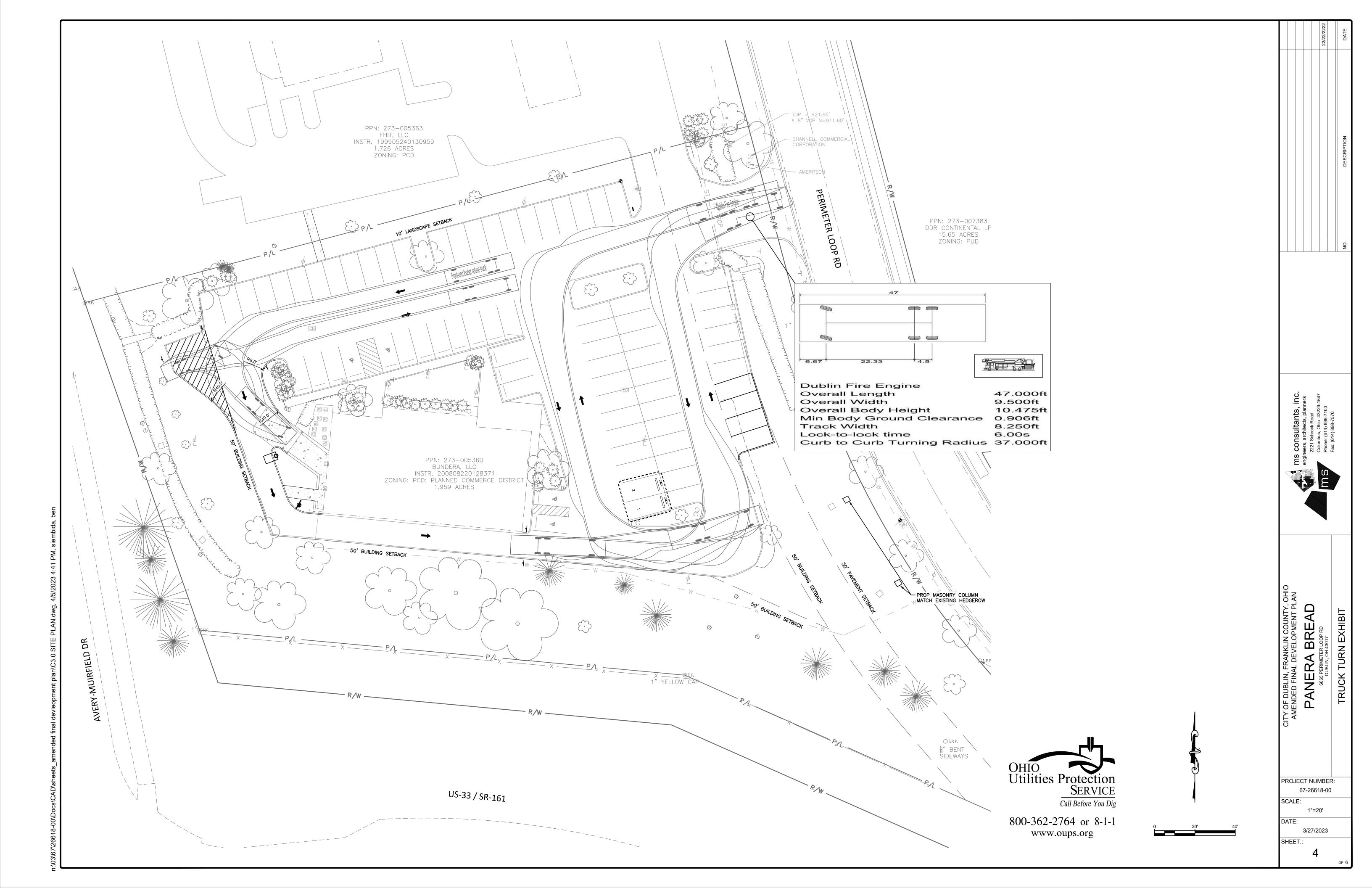
EAST: 1,784,389.396

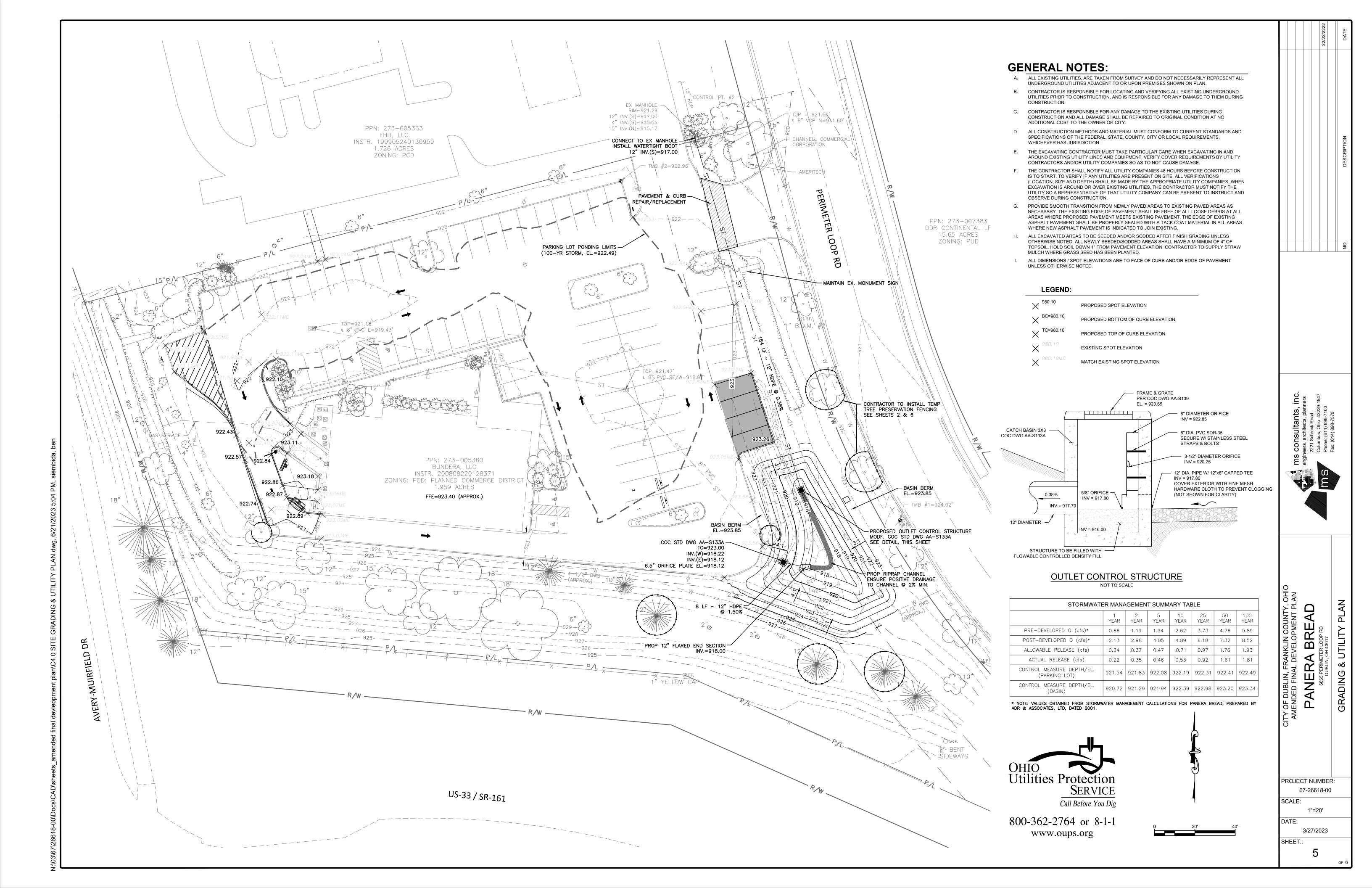
ELEV: 920.32'

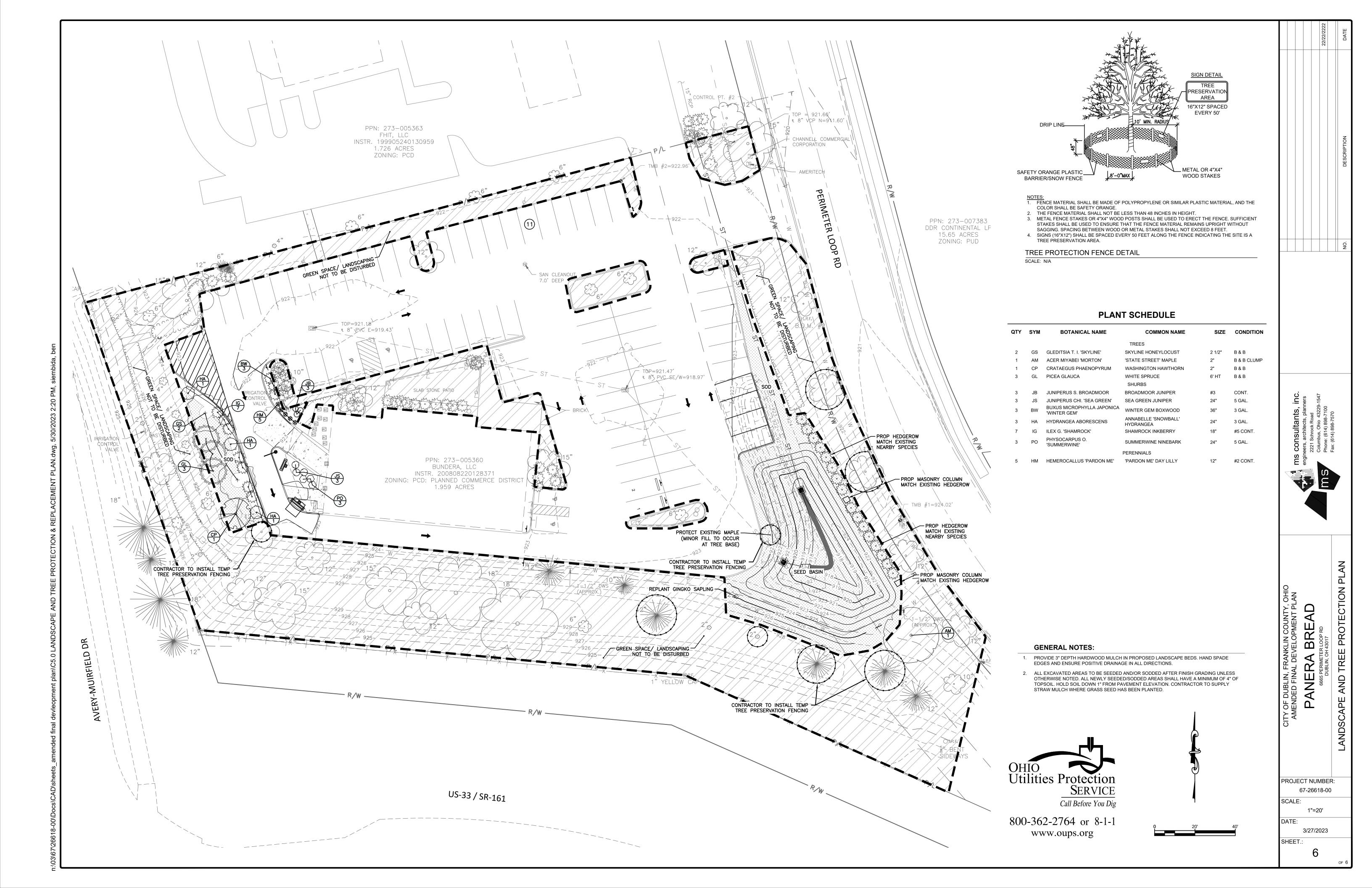
ELEV: 922.96'











AA0003378



Phillips | Sekanick Architects, inc. Architecture | Planning | Consulting

142 East Market Street . Warren . OH . 44481 [p] 330.395.9518 [f] 330.395.4296 [w] www.phillips-sekanick.com

AR0017024

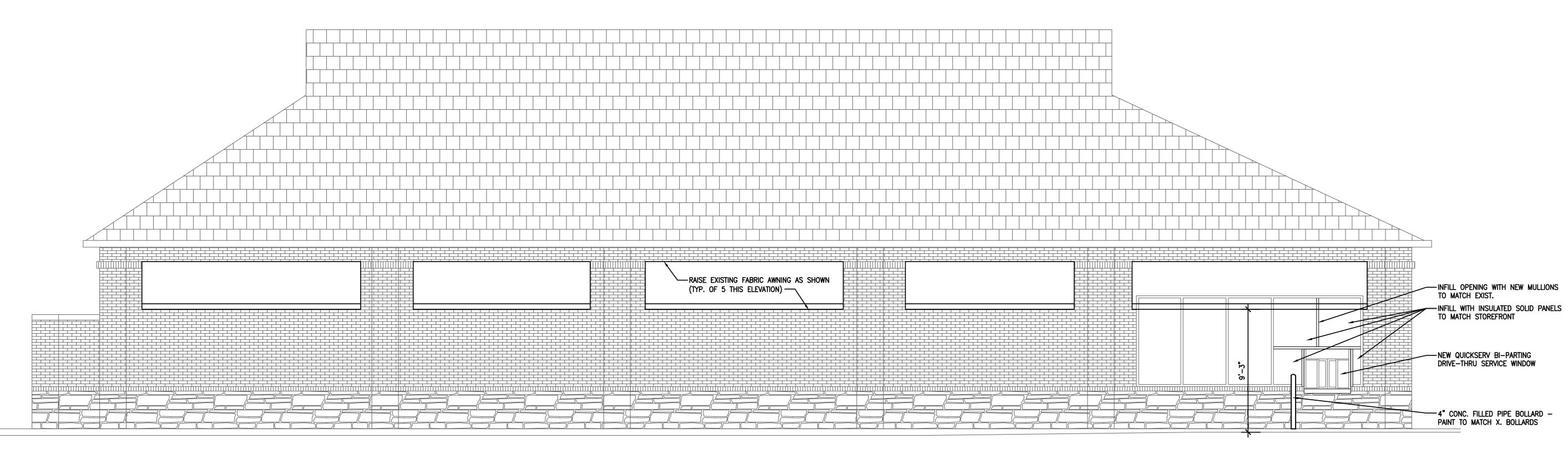
Market neter Road

THESE DOCUMENTS ARE THE PROPERTY OF PHILLIPS | SEKANICK ARCHITECTS, INC. AND ARE PROTECTED BY COPYRIGHT LAWS AND RESTRICTIONS.
© COPYRIGHT 2017, PHILLIPS | SEKANICK ARCHITECTS,

WE CERTIFY THAT THESE DRAWINGS HAVE BEEN PREPARED N OUR OFFICE AND UNDER OUR SUPERVISIONS AND TO THE BEST OF OUR KNOWLEDGE AND BELIEF, COMPLY WITH APPLICABLE LAWS, REGULATIONS AND ORDINANCES OF THE JURISDICTION RELATING TO THE STRUCTURE AND BUILDING.

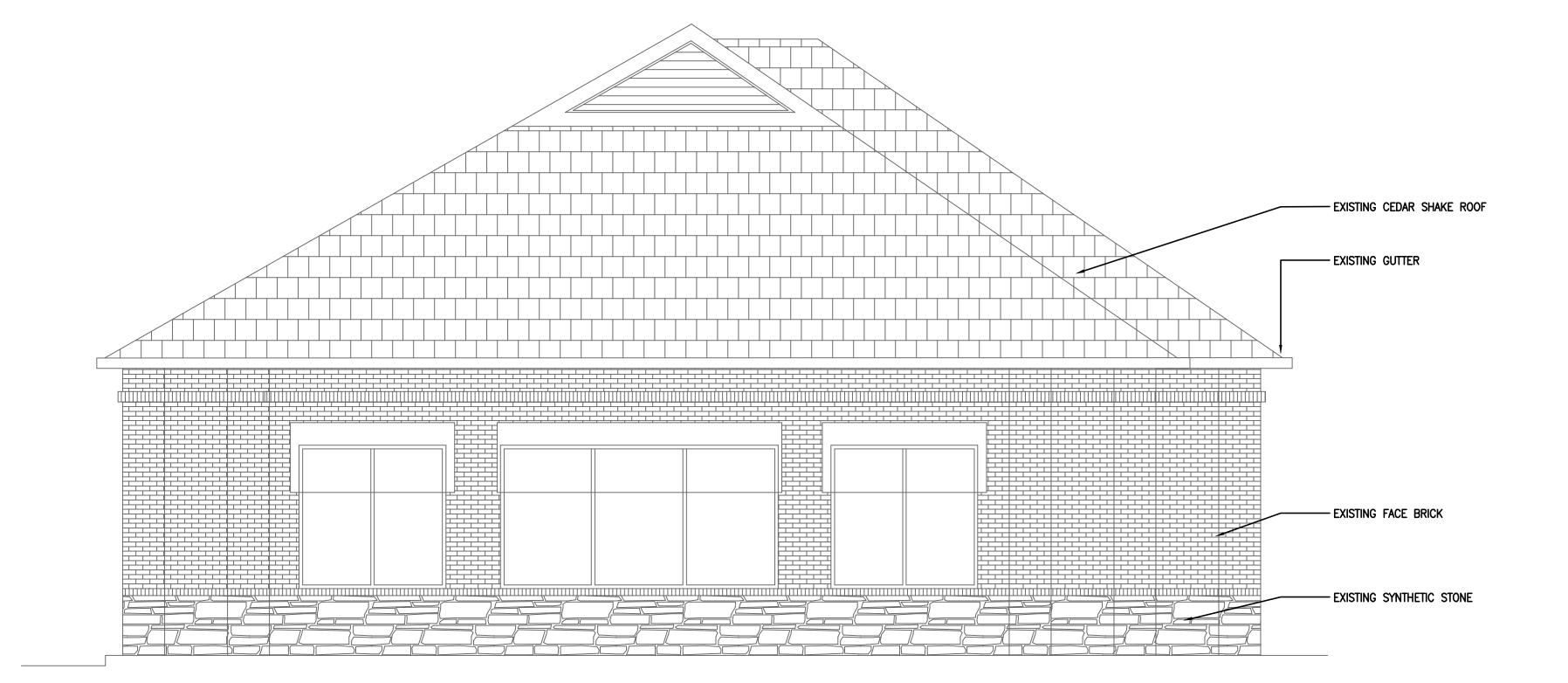
Description

EXTERIOR ARCHITECTURAL **ELEVATIONS**



1 SOUTH ELEVATION

1/4" = 1'-0"



2 EAST ELEVATION

1/4" = 1'-0"

#301

Project Team: AA0003378

Bakery-Cafe:



Phillips | Sekanick Architects, inc. Architecture | Planning | Consulting

142 East Market Street . Warren . OH . 44481 [p] 330.395.9518 [f] 330.395.4296 [w] www.phillips-sekanick.com

Professional Seal:

AR0017024
Project Title:

Bakery Cafe #3011
6665 Perimeter Road
"Avery & 161" The Market
Dublin, OH 43017

READ.

THESE DOCUMENTS ARE THE PROPERTY OF PHILLIPS | SEKANICK ARCHITECTS, INC. AND ARE PROTECTED BY COPYRIGHT LAWS AND RESTRICTIONS.
© COPYRIGHT 2017, PHILLIPS | SEKANICK ARCHITECTS,

WE CERTIFY THAT THESE DRAWINGS HAVE BEEN PREPARED N OUR OFFICE AND UNDER OUR SUPERVISIONS AND TO THE BEST OF OUR KNOWLEDGE AND BELIEF, COMPLY WITH APPLICABLE LAWS, REGULATIONS AND ORDINANCES OF THE JURISDICTION RELATING TO THE STRUCTURE AND BUILDING.

No. Description Date

EXTERIOR ELEVATIONS

Project Number:

XX-XXXX

Drawn By:

Issue Date:

__ A3.

 6/29/2022

 DPM:
 DM:
 CPM:

12" **DRIVE-THRU DRIVE-THRU** 18" SW201.A1 SW201.A2 **SPECIFICATIONS** 1.9" OD Sign Post Material: 1.66" O.D. 14 Gauge Sign Post, Hi-Density Polyethylene Thermoplastic Silver finish 1.90" O.D. 1/8" Nominal Wall Thickness w/Ultra-Violet and Anti-Static Additives Plastic Cap Standard 3/8" Holes **Bollard Cover:** Dome-Top - Lo-Density Polyethylene BOLLARD-Thermoplastic AND POST 1/4" Nominal Wall Thickness BY OTHERS COLOR: Pantone 7540 C 6" schedule 40 steel pipe \equiv = | OPTIONAL CEMENT FILLED BOLLARD MOUNTING METHOD SCALE: 1/2"=1'-0" (3) S/F SIGNS REQUIRED

RAPID PICK UP

Additional numbers available upon request

SCALE: 1" = 1'- 0"

(5) REQUIRED

SINGLE-SIDED TRAFFIC CONTROL SIGNS:

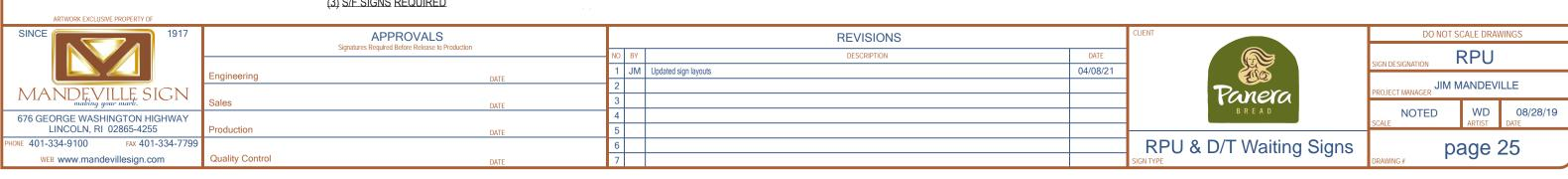
- WHITE .080 ALUMINUM PANELS (DO NOT PRE-DRILL HOLES)
- REFLECTIVE, DIGITALLY PRINTED VINYL GRAPHICS WITH CLEAR OVERLAMINATE
- 10' HEAVY DUTY U-IRON SUPPORT POSTS
- FREE FORMED CONCRETE FOOTINGS

PANERA GREEN
PANTONE 2307 C
C32 M2 Y100 K61
R104 G111 B18
HEX #686F12

SUN DAPPLE
PANTONE 7403 C
C5 M15 Y55 K0
R238 G212 B132
HEX #EED484

WHITE

PANERA SLATE
PANTONE 7540 C
C67 M54 Y46 K40
R75 G79 B84
HEX #484F54





DIRECTIONAL SIGNS

3/4" = 1'-0"

- DIGITALLY PRINTED GRAPHICS ON REFLECTIVE PSV (VINYL)
- COLORS AS SHOWN: WHITE & PMS 7403U PEACH & PANTONE 7489 C
- PANTONE 7540 SHROUD WITH 2" x 2" x 1/8" WALL ALUM. SQ. TUBE POSTS
- DIRECT BURIAL IN FREE-FORMED CONCRETE FOOTING











CLIENT



STORE NUMBER N/A

VARIOUS

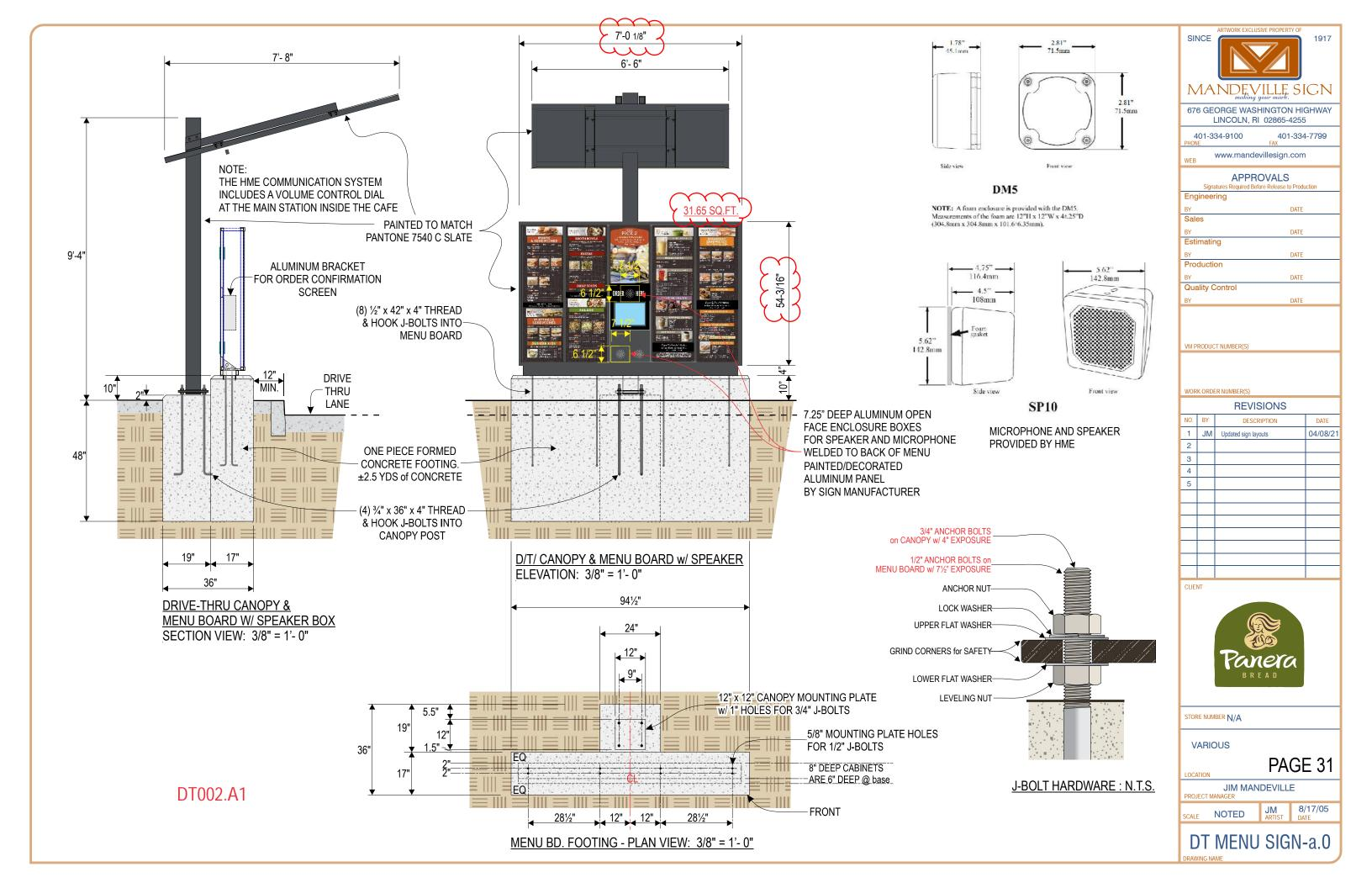
PAGE 27

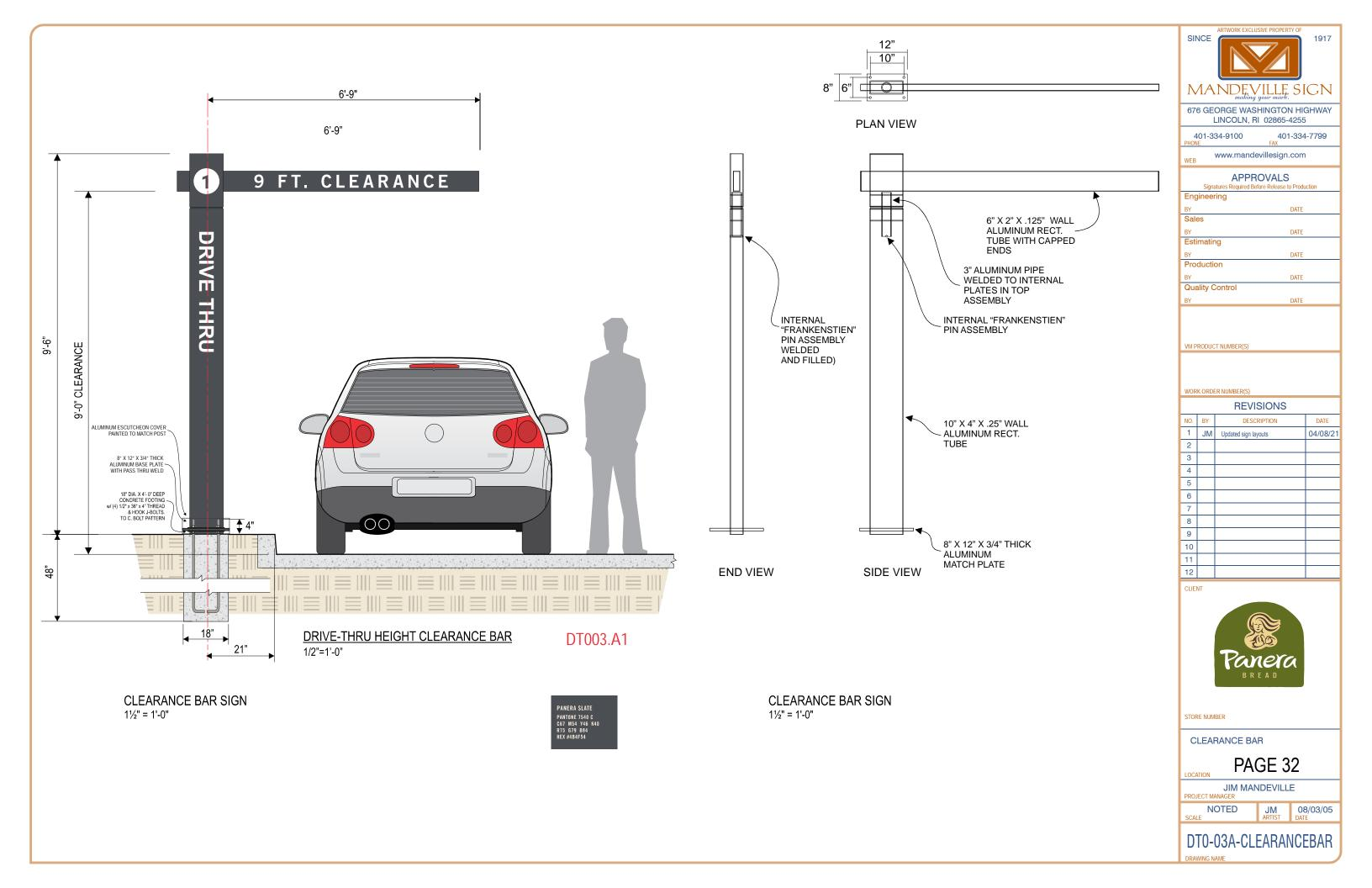
JIM MANDEVILLE

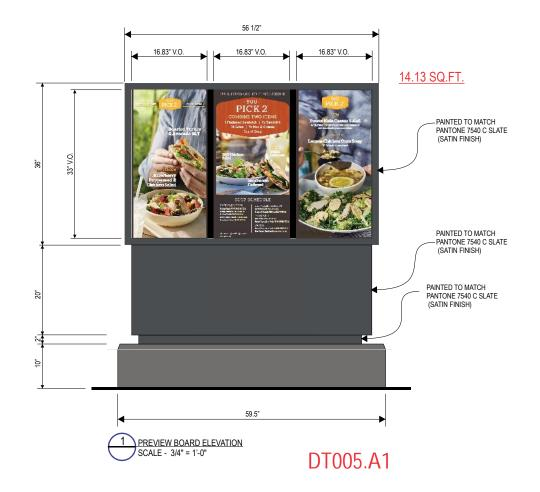
PROJECT MANAGER SCALE NOTED

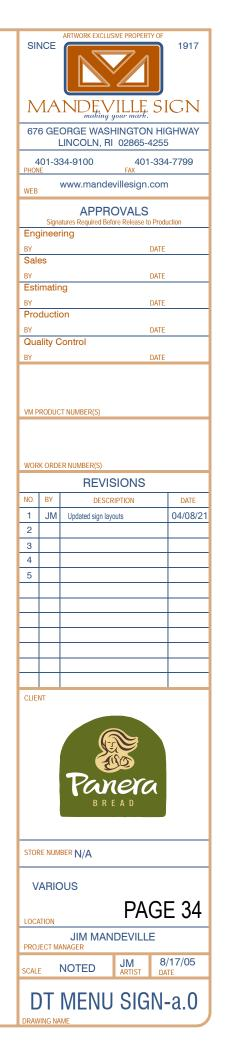
JM 2/21/06
ARTIST DATE


DT-DIRECTIONAL SIGNS











32 sf menu board detail



DRIVE THRU LANES (PAVEMENT)

Arrows can be rotated for left and right options

