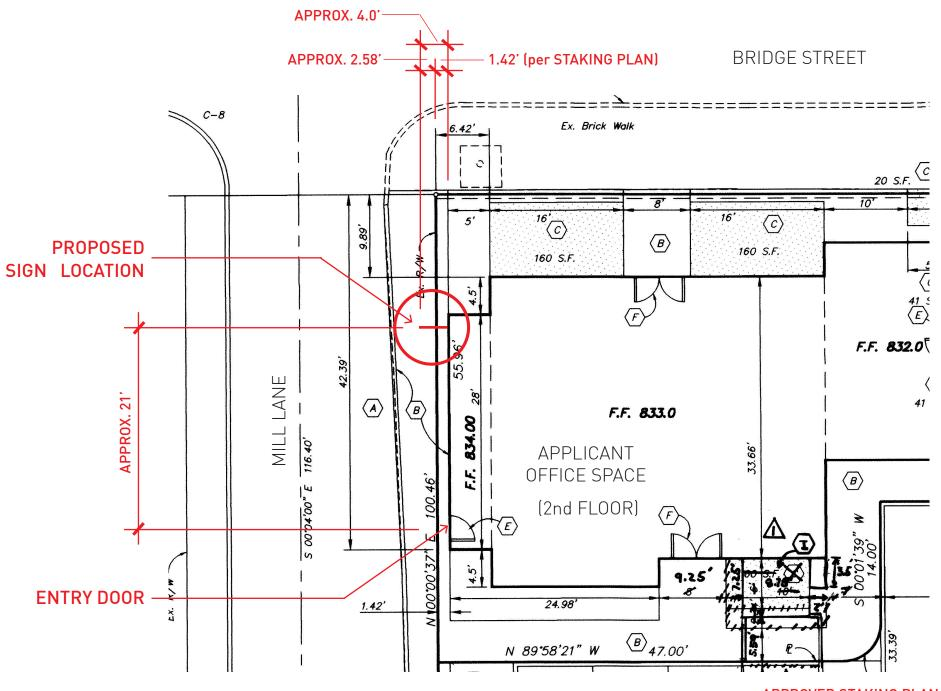






25 W. BRIDGE

PARCEL INFORMATION

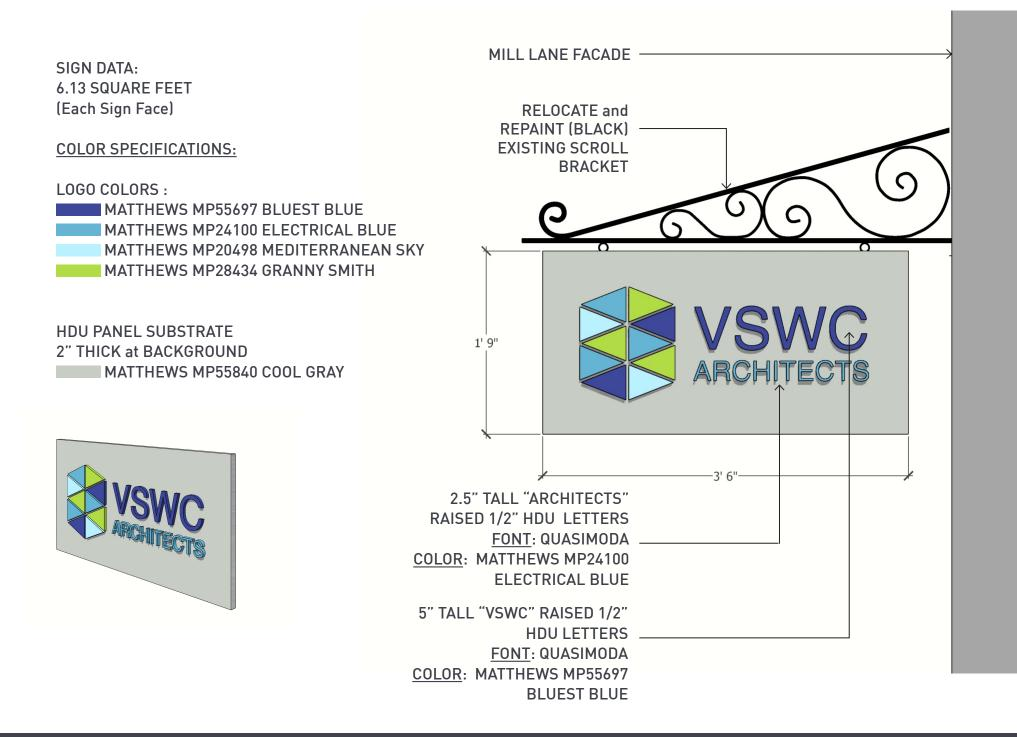


APPROVED STAKING PLAN

SIGN PLAN with RIGHT-of-WAY INFORMATION

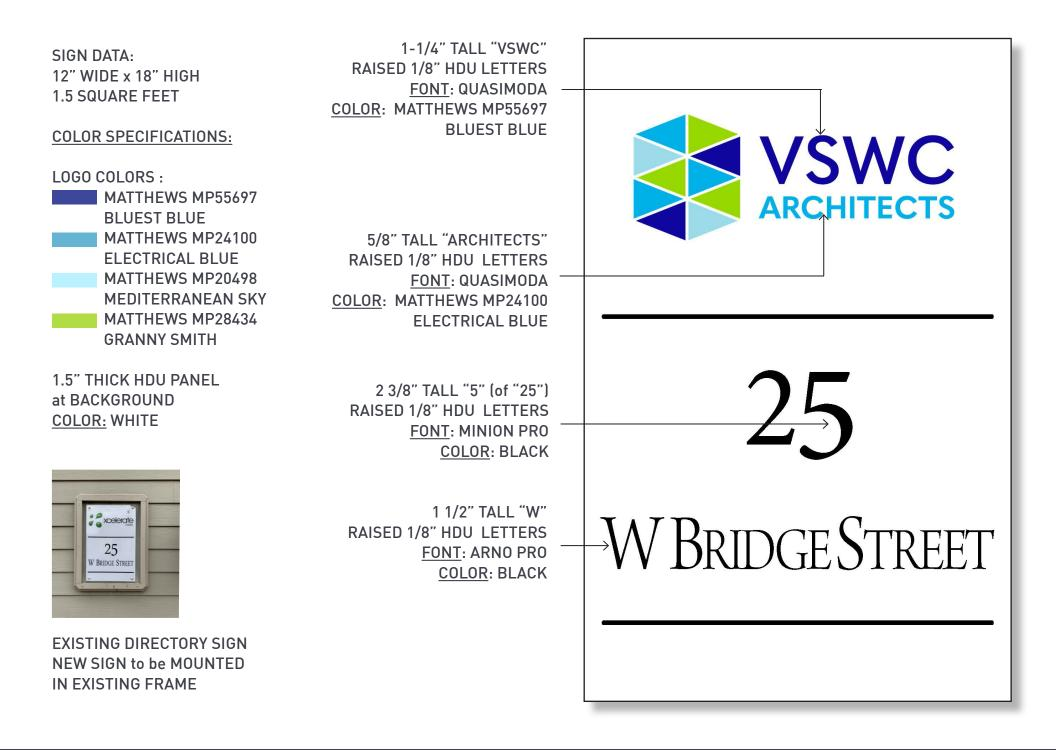
## 25 W. BRIDGE





## PROPOSED EXTERIOR SIGN ELEVATION

## 25 W. BRIDGE



25 W. BRIDGE

PROPOSED EXTERIOR DIRECTORY SIGN ELEVATION



## PROPOSED EXTERIOR SIGN ELEVATION

25 W. BRIDGE